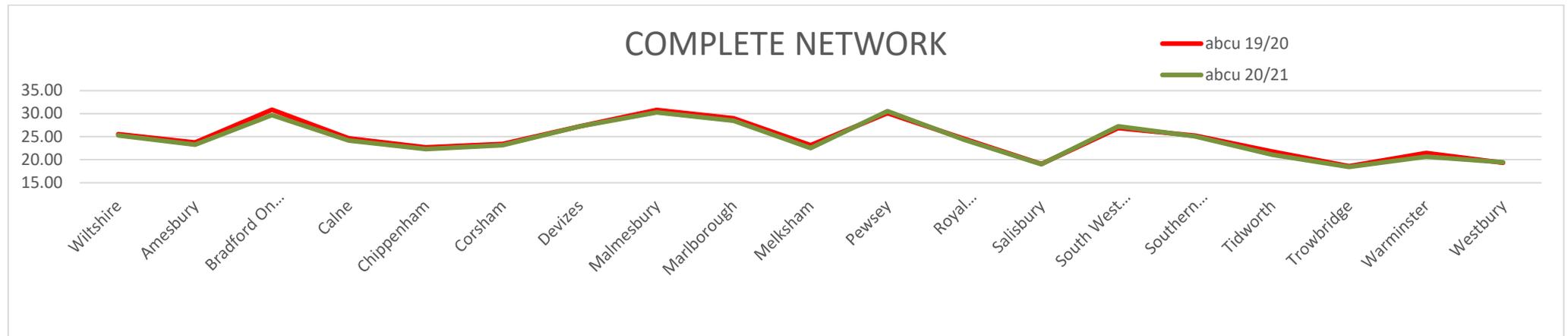
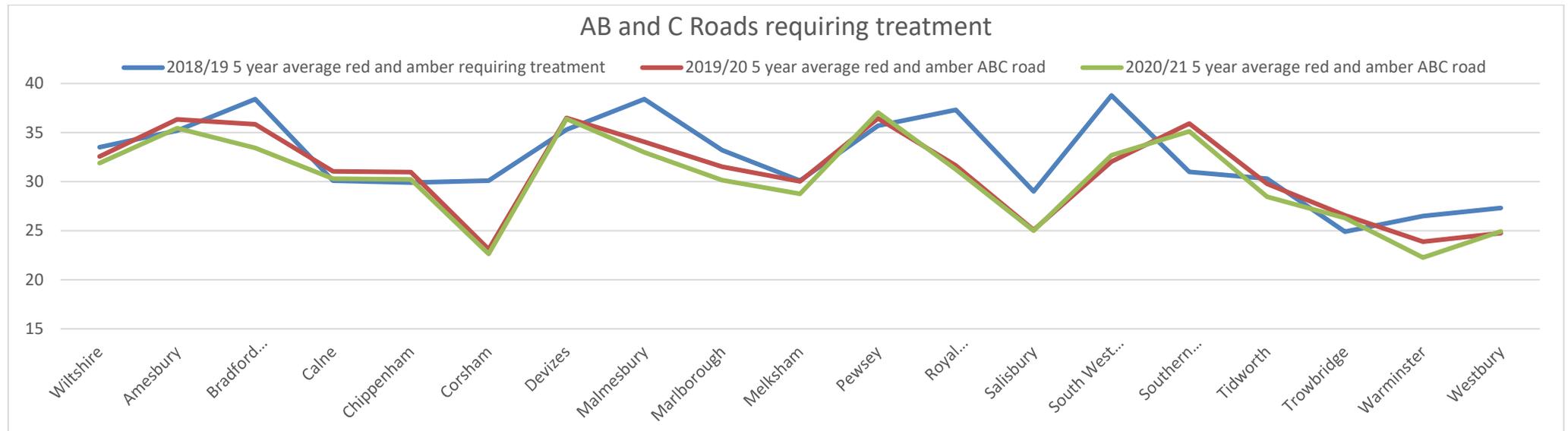


**Wiltshire Highways
Maintenance Programme
2022/23 – 2026/27**

**Malmesbury Area Board
First rev**

CURRENT CONDITION BY AREA BOARD

TOTAL % OF THE ADOPTED NETWORK REQUIRING MAINTENANCE



A 5 year average is used to monitor the condition of the network due to the surveying regime of undertaking a 50% network length

The graphs show that even with a deteriorating network the targeted maintenance schemes are generally improving the overall condition of the roads within Wiltshire, a rolling 5 year programme and funding process is designed to allocate resources to those areas with a higher percentage of poor roads based on their network length.

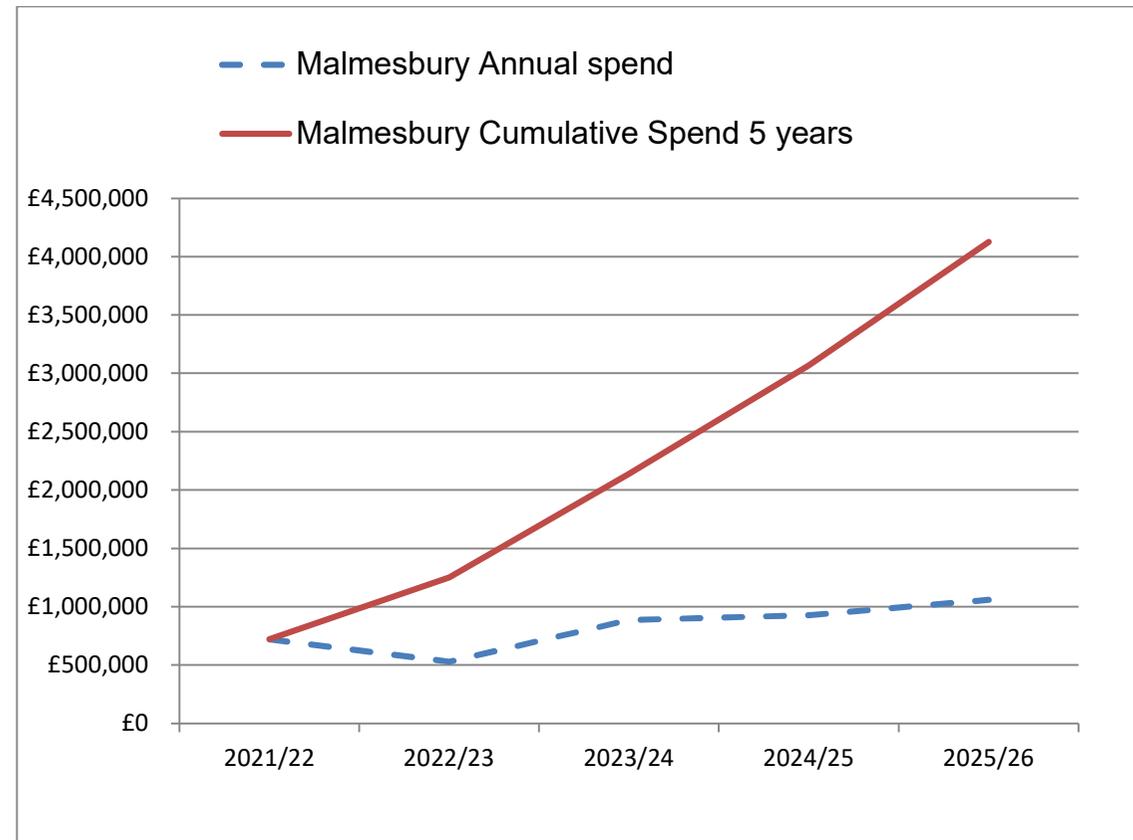
The target is for all area boards to be at the same low level of around 20% of the network requiring some form of maintenance

Spend profile

	Malmesbury Annual spend	Malmesbury Cumulative Spend 5 years
2022/23	£556,854	£556,854
2023/24	£846,223	£1,403,077
2024/25	£803,000	£2,206,077
2025/26	£573,000	£2,779,077
2026/27	£890,000	£3,669,077
total	£3,669,077	

£3,376,918 average 5-year Wiltshire area board budget

CONDITION 5-year average red and amber requiring treatment	Wiltshire	Malmesbury
AB and C roads 2018/19	33.5	38.4
AB and C roads 2019/20	32.57	34.05
AB and C roads 2020/21	31.90	32.99
2019/20 Unclassified	18.50	27.50
2020/21 Unclassified	18.60	27.55



Some schemes have been postponed due to covid issues, i.e. if they are on the route to a vaccination centre or to a key industrial area, these works have been moved to 2022/2023, potential budget issues may mean they are delayed for longer **The condition table is to be updated and the delayed works need to be added into the programme**

The following pages detail the schemes that have been considered in the 5year plan,

MALMESBURY AREA BOARD

DELAYED WORKS DUE TO BUDGET ISSUES

A429	MALM_21_0005	A429 SOUTH OF KINGWAY BRIDGE	C1 GRITTLETON SHERSTON TURN	JOINT BEFORE KINGWAY BRIDGE HULLAVINGTON	SURFACING	730	2021/22
A429	MALM_21_0002	30 MPH CORSTON NORTH to 40 MPH SOUTH OF BURTON HILL (MALMESBURY)	30 MPH CORSTON NORTH	40 MPH SOUTH OF BURTON HILL (MALMESBURY)	SURFACING	1490	2021/22

B4069	MALM_22_0002	THE BANKS VARIOUS AREAS (LYNEHAM BANKS)	TELEPHONE EXCHANGE	BEND BY A J AUTOS	SURFACING	1300	2022/23
B4040	MALM_22_0003	CROSSHAYES LANE / ST DENNIS LANE	ABBOTS GARDEN	B4040 HIGH STREET	SURFACING	310	2022/23
C90	MALM_22_0004	OAKSEY ROAD	30MPH MINETY (NORTH)	30MPH OAKSEY	SURFACE DRESSING	2600	2022/23
C83	MALM_22_0005	FLINTHAM HILL EASTCOURT	30 MPH EASTCOURT	30 MPH OAKSEY	SURFACE DRESSING	1220	2022/23
C92	MALM_22_0006	ASHLEY ROAD	COUNTY BOUNDARY	CRUDWELL LANE CHEDGLOW	SURFACE DRESSING	1660	2022/23
UC	MALM_22_0008	ST JOHNS / BASKERVILLE HILL (MALMESBURY)	B4042	END	MICRO ASPHALT	350	2022/23
UC	MALM_22_0009	SHALLOWBROOKS LANE	C68	FARM	SURFACING	250	2022/23

UC	MALM_23_0001	ST ALDHELMS ROAD TO BURNHAM RD, MALMESBURY (CARRIAGEWAY REPAIRS)			CARRIAGEWAY REPAIRS	423	2023/24
B4042	MALM_23_0002	B4042 WEST OF BRINKWORTH (CARRIAGEWAY REPAIRS)			CARRIAGEWAY REPAIRS	1433	2023/24
UC	MALM_23_0003	PARK ROAD, MALMESBURY			SURFACING	374	2023/24
UC	MALM_23_0004	OLD ALEXANDER ROAD, MALMESBURY			SURFACING	252	2023/24
UC	MALM_23_0005	NEWNTON GROVE, MALMESBURY			SURFACING	99	2023/24
UC	MALM_23_0006	ATHELSTAN ROAD, MALMESBURY			SURFACING	136	2023/24
UC	MALM_23_0007	SHIPTON LANE	WEST STREET	HOLLOW STREET	REQUIRES REVIEW	320	2023/24

B4040	MALM_23_0008	GLOUCESTER STREET AND ABBEY ROW	JOINT AT END OF CHURCH BUILDINGS	THE TRIANGLE WAR MEMORIAL	SURFACING	220	2023/24
UC	MALM_23_0009	ST MARYS STREET MALMESBURY	THE TRIANGLE	HORSEFAIR	SURFACING	110	2023/24
UC	MALM_23_0010	WHITE LION PARK WHOLE EXTENTS	PARKLANDS	ENDS SPURS INCLUDED	MICRO ASPHALT	486	2023/24
UC	MALM_23_0011	FOUR ACRE CLOSE ASHTON KEYNES	RIXON GATE ROAD	END	MICRO ASPHALT	108	2023/24
UC	MALM_25_0002	THE LEAZE ASHTON KEYNES	BACK STREET	END	MICRO ASPHALT	100	2023/24
UC	MALM_25_0003	THE LOTTS ASHTON KEYNES	EASTFIELD	END	MICRO ASPHALT	117	2023/24
C78	MALM_25_0004	KNOCKDOWN RD SHERSTON	GREEN LANE XRDS	30 MPH LIMIT SHERSTON	SURFACING	480	2023/24

UC	MALM_24_0001	HOLLOW STREET, GREAT SOMERFORD, NR MALMESBURY	TOP STREET	ROW	REQUIRES REVIEW	1186	2024/25
UC	MALM_24_0002	THE DERRY	B4696	C2 HIGH ROAD	SURFACING	575	2024/25
C84	MALM_24_0003	COUNTY BOUNDARY TO B4040 (LUCKINGTON)	COMPLETE LENGTH		INLAY LOCAL RECON	1060	2024/25
UC	MALM_24_0004	ROAD THROUGH WILLESLEY	C27 TETBURY ROAD WILLESLEY	A433 INC TRIANGLE AREA	SURFACE DRESSING	1160	2024/25
C14	MALM_24_0005	C14 N OF TWATLEY FARM MALMESBURY	COUNTY BOUNDARY	B4040 (BROKENBOROUGH)	SURFACE DRESSING	1560	2024/25
B4042	MALM_24_0006	B4042 HIGH STREET PART	PRIORY RBT NEW SURFACE JOINT	ST JOHNS STREET INC JUNCTION AREA	SURFACING	250	2024/25
C68	MALM_24_0007	GLOUCESTER ROAD PART AND FIRESTATION ROUNDABOUTS	KINGFISHER MILL JUNCTION	TO AND INCLUDING DOUBLE ROUNDABOUTS TO BACK OF ISLANDS	MILES MAC	400	2024/25
C45	MALM_25_0006	C45 DAUNTSEY TO SOMERFORD	C107 BRINKWORTH ROAD	THE STREET LITTLE SOMERFORD	SURFACE DRESSING	4200	2024/25

C84	MALM_25_0001	C84 EAST OF ALDERTON CROSSROADS	T JCT NORTH OF RAIL TUNNEL	ALDERTON CROSSROADS	SURFACE DRESSING	890	2025/26
UC	MALM_25_0005	NORTH END GARDENS SHERSTON	NORTH END GARDENS SHERSTON	SANDPITTS LANE	MICRO ASPHALT	110	2025/26
C88	MALM_25_0007	STOPPERS HILL SOMERFORD GREEN	B4042	C76 QUEEN STREET	SURFACE DRESSING	1420	2025/26

C66	MALM_25_0008	CLAY STREET LITTLE SOMERFORD	40 MPH LIMIT LITTLE SOMERFORD	B4042	SURFACE DRESSING	670	2025/26
C76	MALM_25_0009	C76 CRUDWELL TO EASTCOURT	A429 CRUDWELL	30 MPH EASTCOURT	SURFACE DRESSING	1752	2025/26
UC	MALM_25_0010	ALLENGROVE LANE LUCKINGTON	COUNTY BOUNDARY GUIDE POST	CHERRY ORCHARD LANE	SURFACE DRESSING	410	2025/26
C92	MALM_26_0001	C92 MURCOTT	THE STREET CRUDWELL	EASTCOURT LANE	SURFACE DRESSING	1660	2025/26

C84	MALM_24_0003	COUNTY BOUNDARY TO B4040 (LUCKINGTON)	COUNTY BOUNDARY GUIDE POST	B4040	SURFACE DRESSING	1070	2026/27
C94/361	MALM_26_0002	B4040 SHERSTON ROAD MALMESBURY	CORN GASTONS	JOINT BEFORE BREMILHAM ROAD	SURFACING	490	2026/27
B4040	MALM_26_0003	B4040 HIGHSTREET LUCKINGTON PART	C ROAD TO ALDERTON JUNCTION	TO 30 MPH LUCKINGTON	SURFACING	210	2026/27
B4040	MALM_26_0004	B4040 SUNSET HILL	ADJ TO WEIGHBRIDGE	GILBOA COTTAGES	SURFACING	285	2026/27
UC	MALM_26_0005	SOUTHFIELD LANE MILBOURNE	MONKS WAY MILBOURNE	ADOPTION END	SMALL SPECIALLIST SURFACING	310	2026/27
UC	MALM_26_0006	WATERHAY	SLOW LANE LEIGH	MID POINT OF LANE SEE PLAN	MILES MAC	550	2026/27
C70	MALM_26_0007	LOWER WATERHAY TO 30 MPH ASTON KEYNES	UC LOWER WATERHAY	30 MPH ASHTON KEYNES	SURFACE DRESSING	1250	2026/27
C71	MALM_26_0008	C70 - B4040 TO UC LOWER WATERHAY PART	BOURNELAKE FARM	BROOK FARM	MILES MAC	1100	2026/27

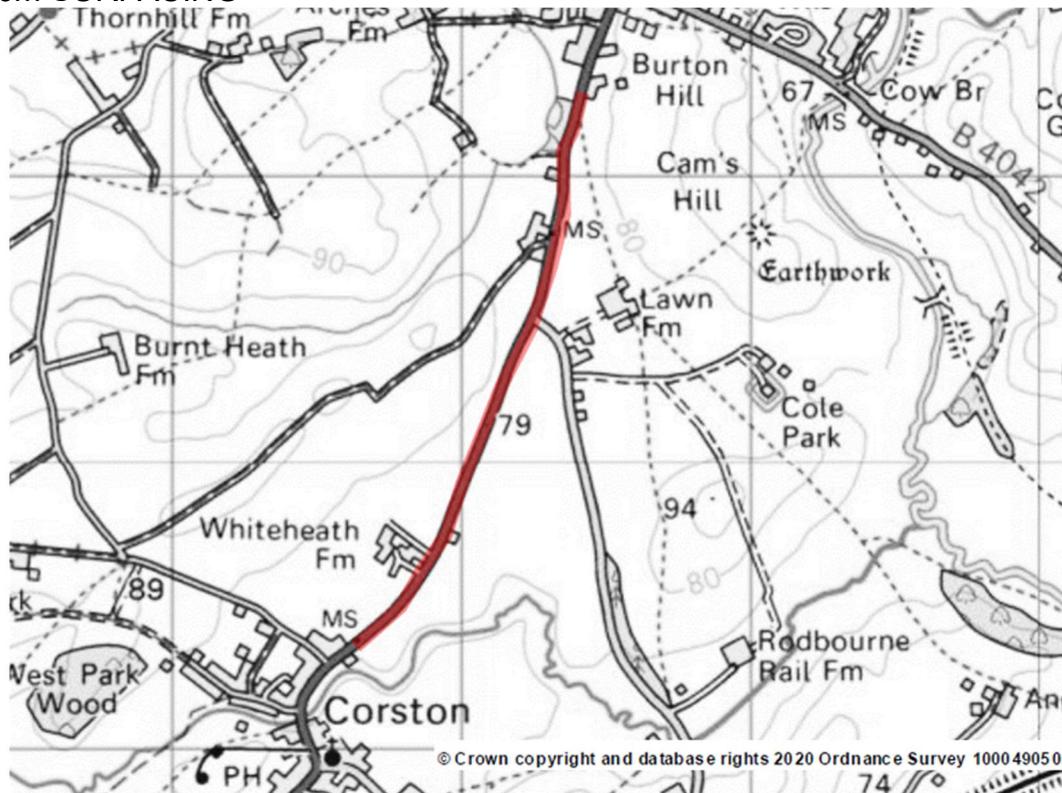
B4014	MALM_FF_0001	B4014 DYSON TO COOPERS FARM	DYSON NORTHERN ENTRANCE	COOPERS FARM	SURFACING	877	FF
C88	MALM_FF_0002	STOPPERS HILL - PART BEND	PENNS LODGE FARM	FARM GATE	SMALL SPECIALLIST SURFACING	510	FF
B4040	MALM_FF_0003	B4040 STONE HILL PART BEND	COCKROOST FARM HOUSE / BEULAH	UPPER STONEHILL HOUSE BOUNDARY	SURFACING	325	FF
B4040	MALM_FF_0004	B4040 SUMMERHOUSE LODGE AREA	PURLEUS HOUSE	DOG TRAP LANE	SURFACING	840	FF

MALMESBURY AREA BOARD

DELAYED WORKS 2021/22

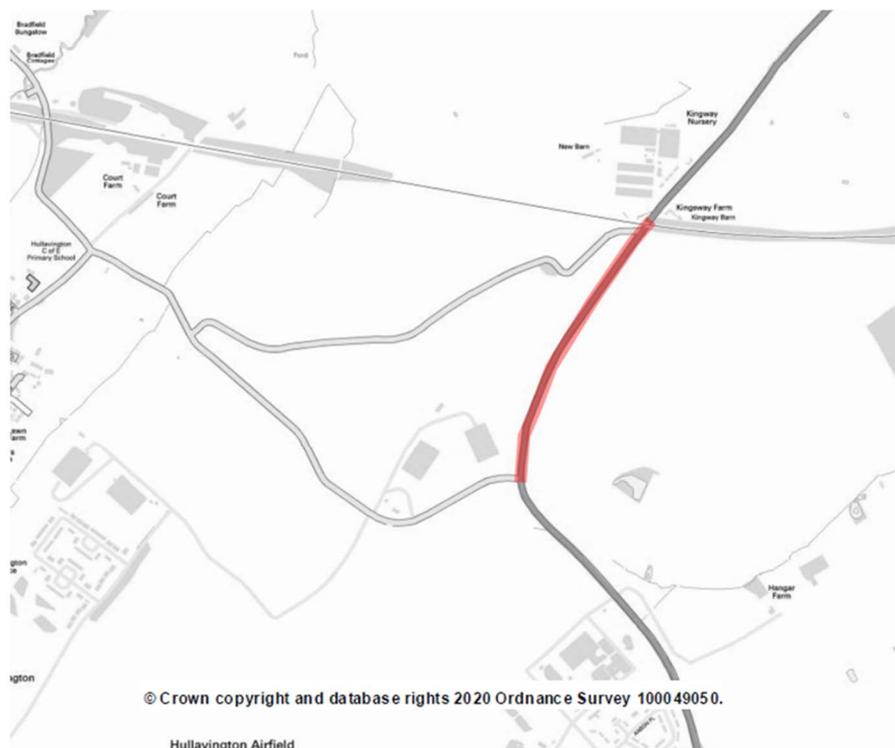
A429 30 MPH CORSTON NORTH TO 40 MPH SOUTH OF BURTON HILL (MALMESBURY)

Length 1490m SURFACING



A429 SOUTH OF KINGWAY BRIDGE from C1 GRITTLETON SHERSTON TURN to JOINT BEFORE KINGWAY BRIDGE HULLAVINGINGTON

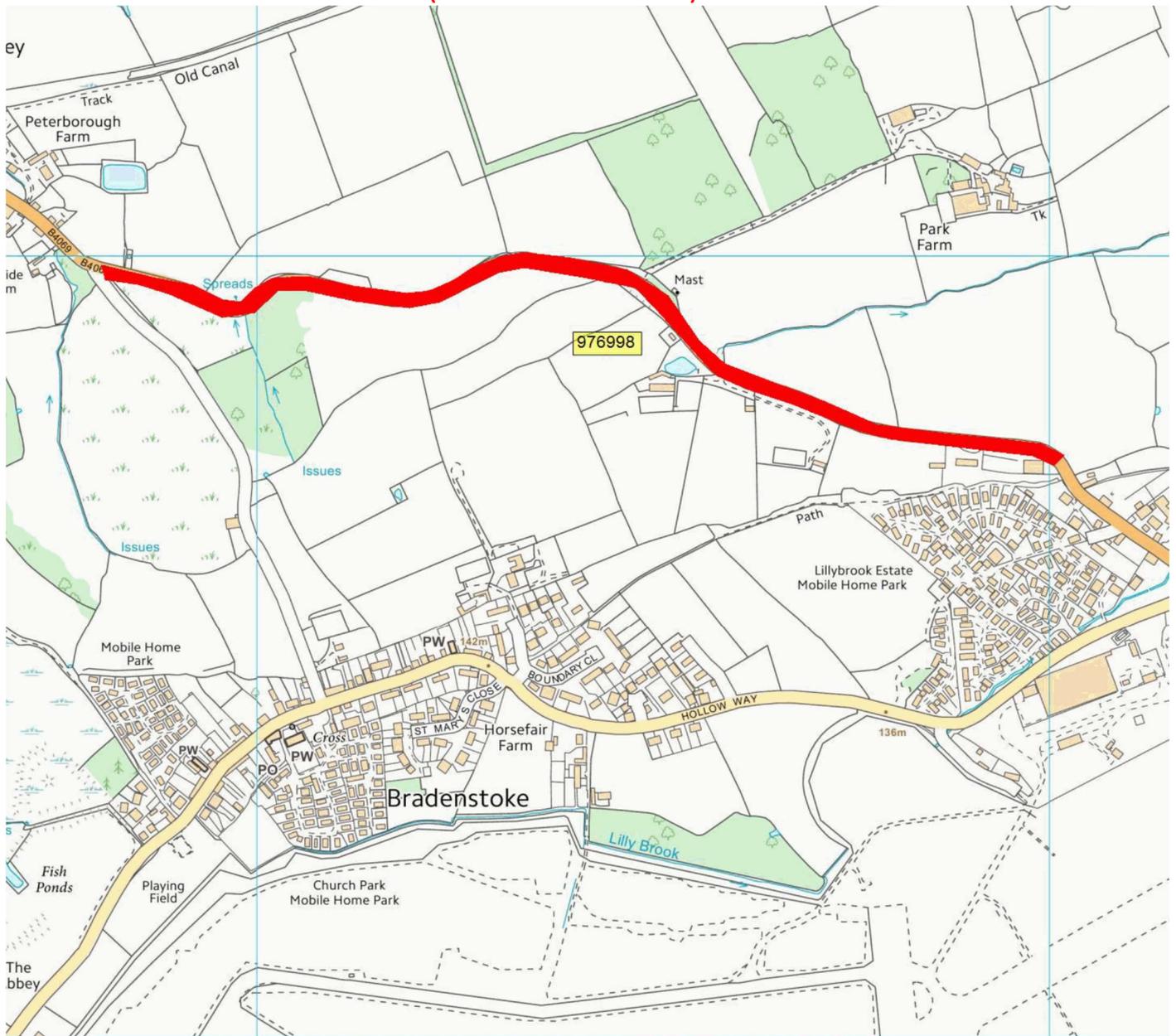
Length 730m SURFACING



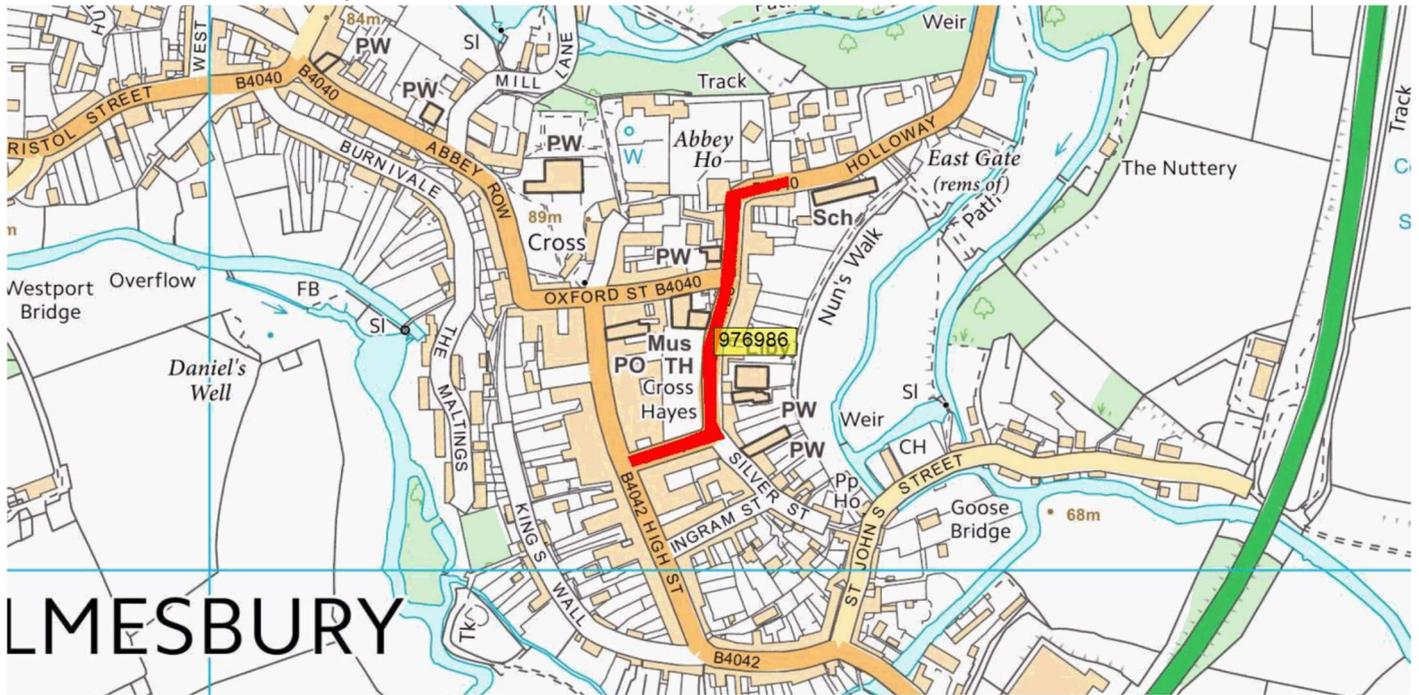
5 year plan
Is continued on the following pages
Note where roads are being surface dressed they will be pre patched in the
previous year

5 year plan 2022/23

THE BANKS VARIOUS AREAS (LYNEHAM BANKS) SURFACING



CROSSHAYES LANE / ST DENNIS LANE SURFACING



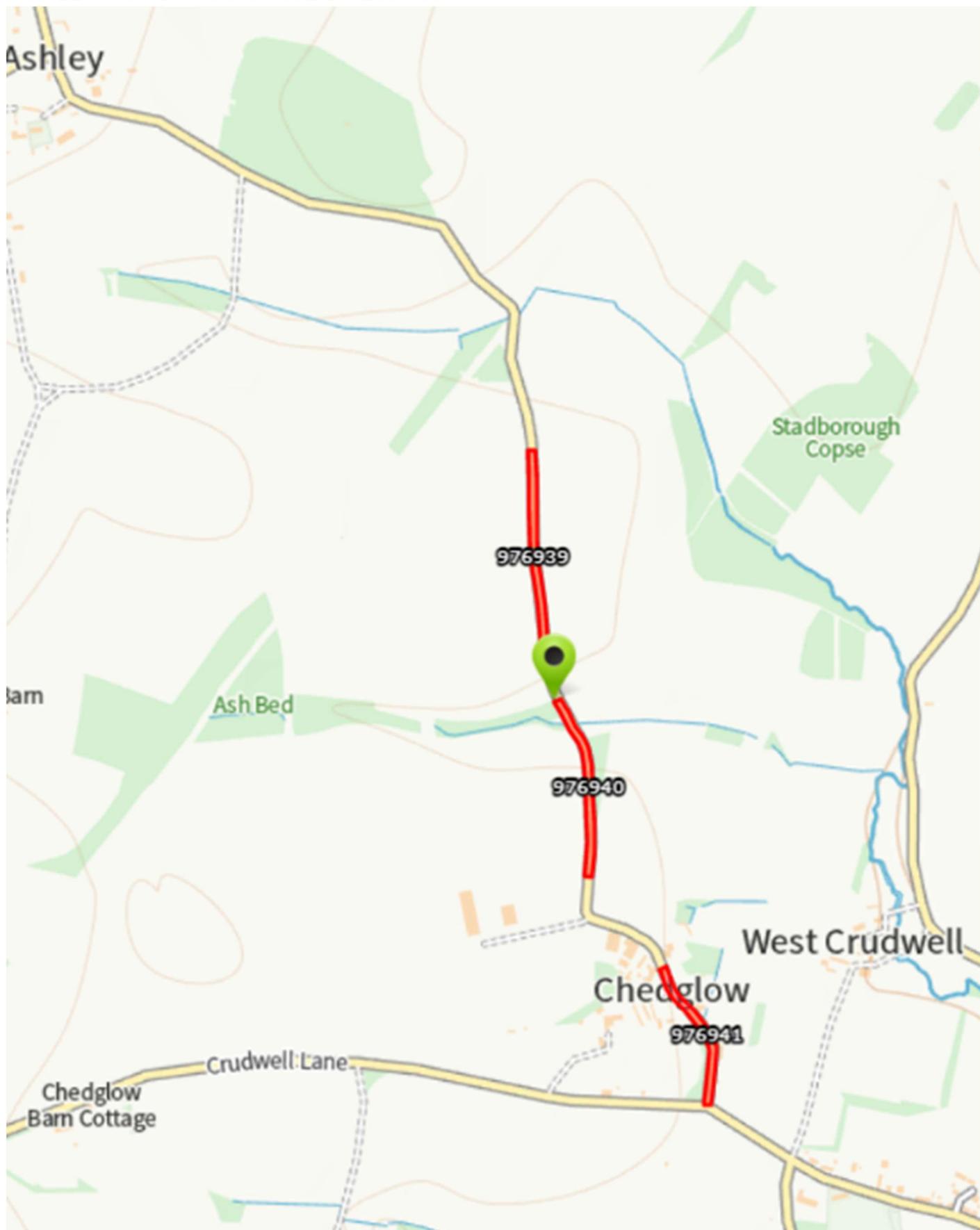
OAKSEY ROAD SURFACE DRESSING



FLINTHAM HILL EASTCOURT SURFACE DRESSING



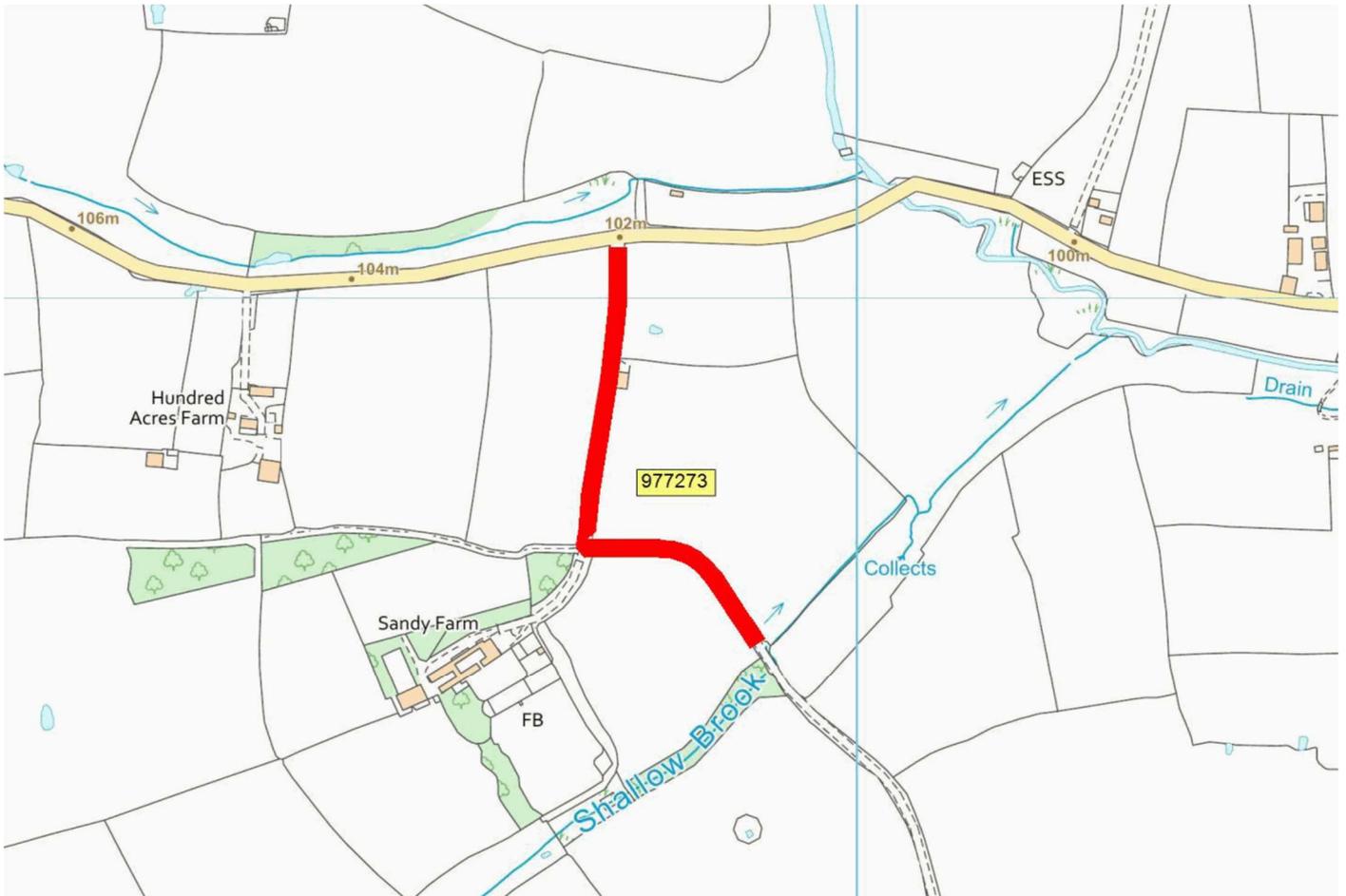
ASHLEY ROAD SURFACE DRESSING



ST JOHNS / BASKERVILLE HILL (MALMESBURY) MICRO ASPHALT



SHALLOWBROOKS LANE SURFACING

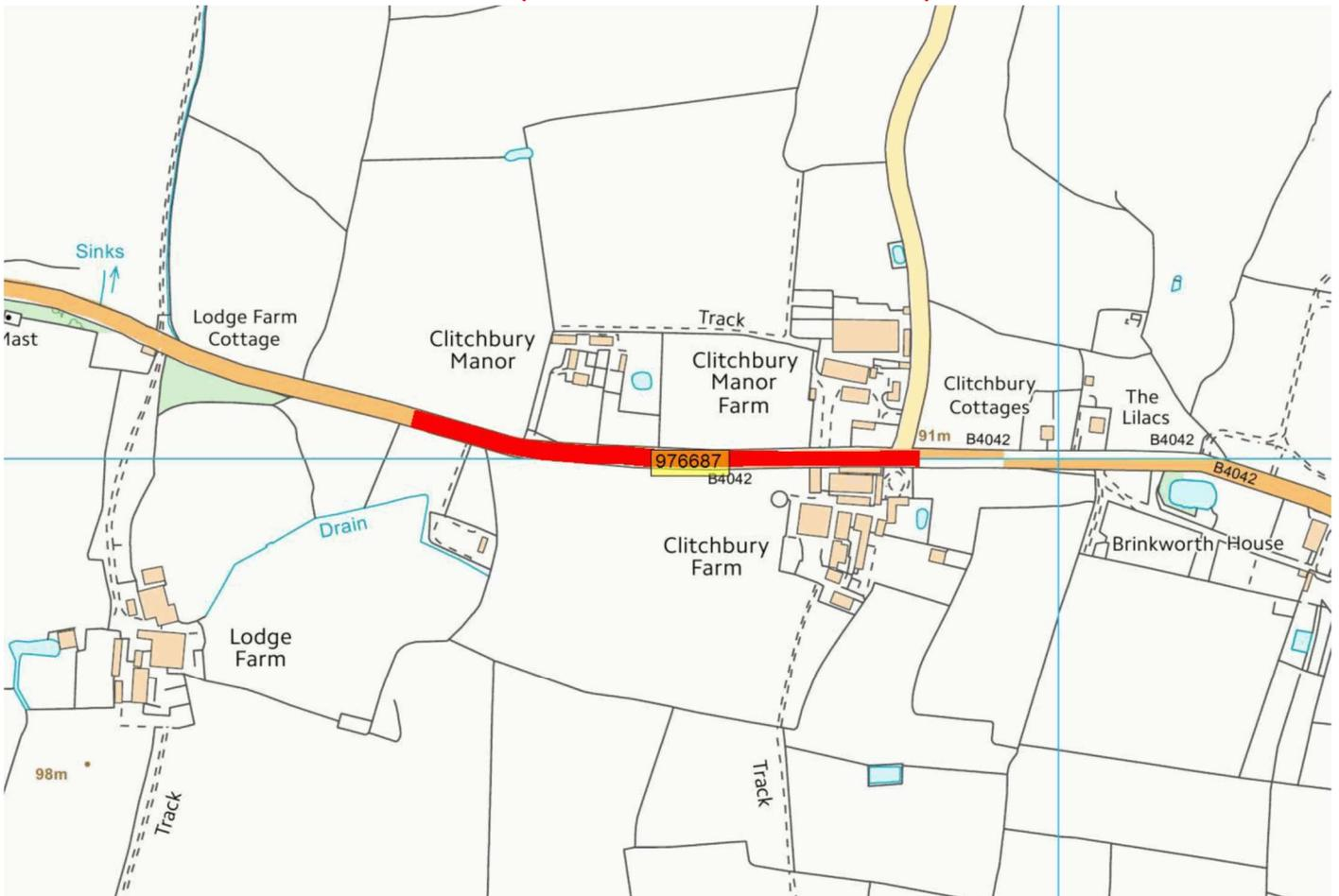


5 year plan 2023/24

ST ALDHELMS ROAD TO BURNHAM RD, MALMESBURY (CARRIAGEWAY REPAIRS)



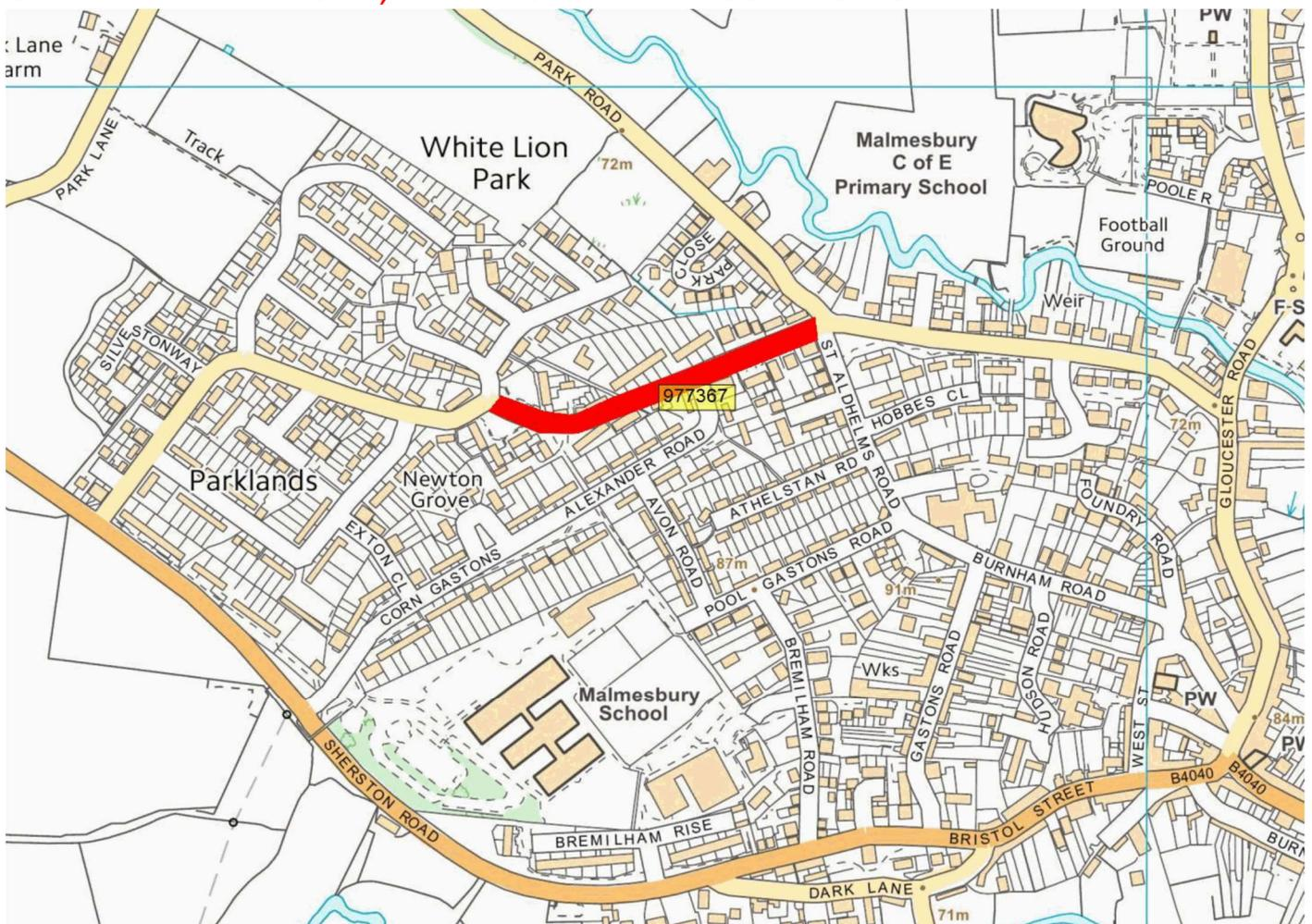
B4042 WEST OF BRINKWORTH (CARRIAGEWAY REPAIRS)



PARK ROAD, MALMESBURY SURFACING



OLD ALEXANDER ROAD, MALMESBURY SURFACING



NEWNTON GROVE, MALMESBURY SURFACING



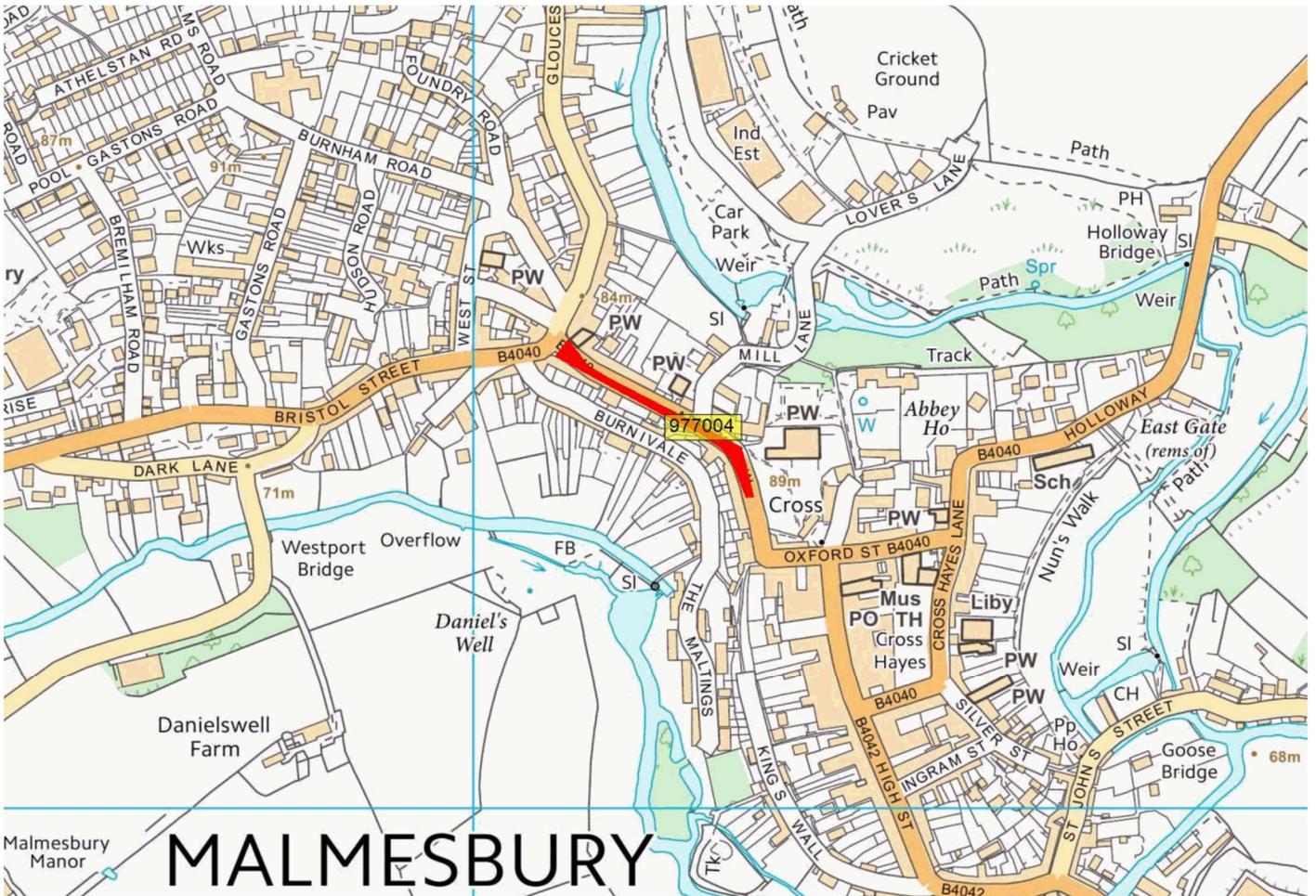
ATHELSTAN ROAD, MALMESBURY SURFACING



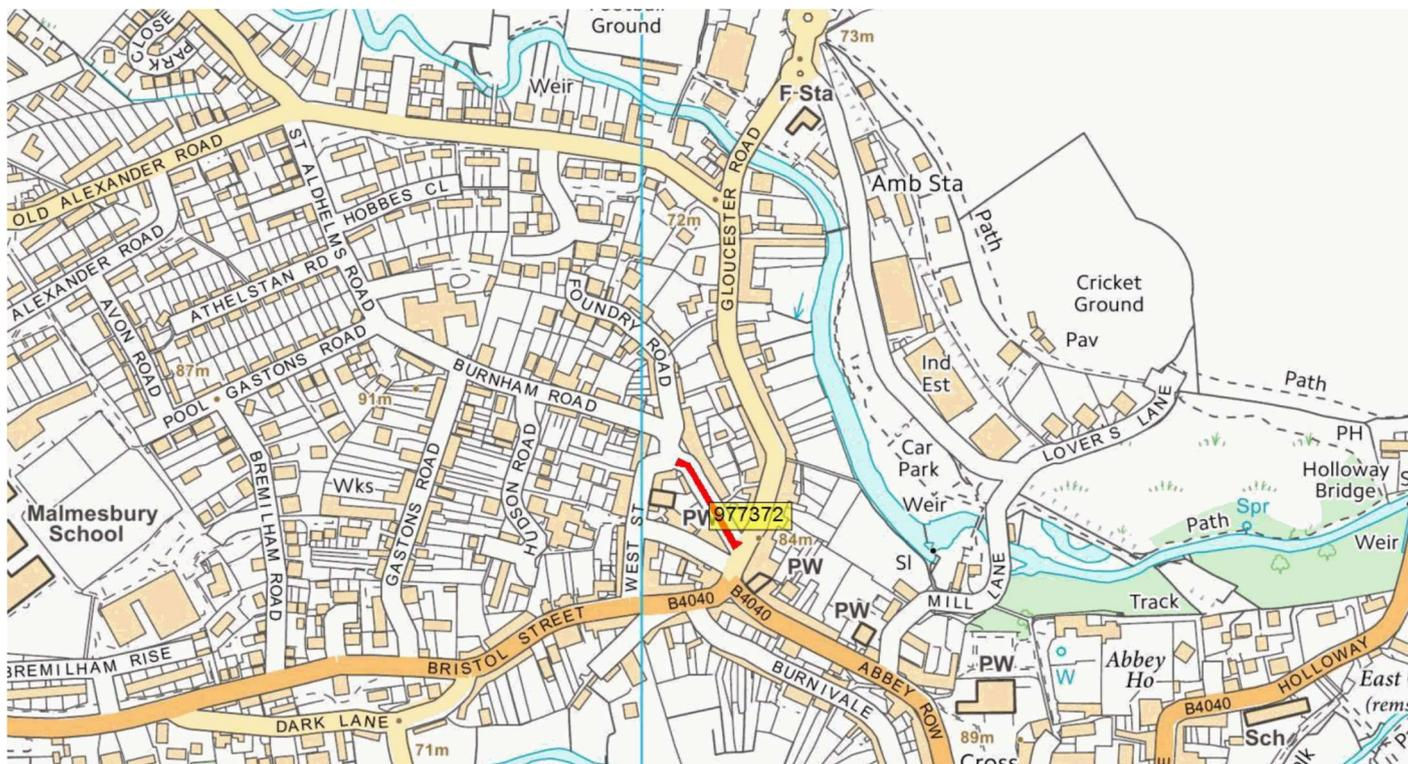
SHIPTON LANE REQUIRES REVIEW



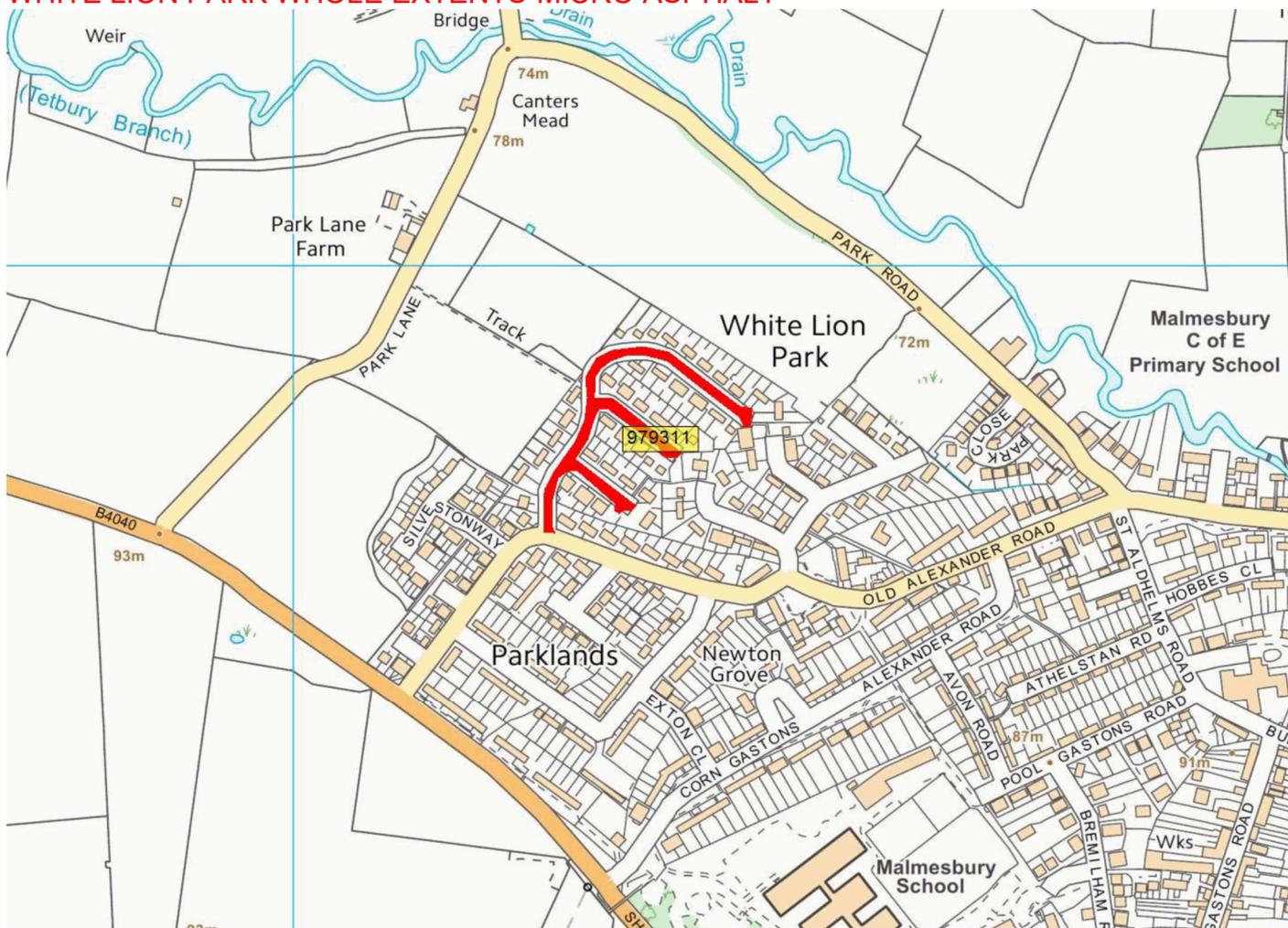
GLOUCESTER STREET AND ABBEY ROW SURFACING



ST MARYS STREET MALMESBURY SURFACING



WHITE LION PARK WHOLE EXTENTS MICRO ASPHALT



FOUR ACRE CLOSE ASHTON KEYNES MICRO ASPHALT



THE LEAZE ASHTON KEYNES MICRO ASPHALT



THE LOTTS ASHTON KEYNES MICRO ASPHALT



KNOCKDOWN RD SHERSTON SURFACING

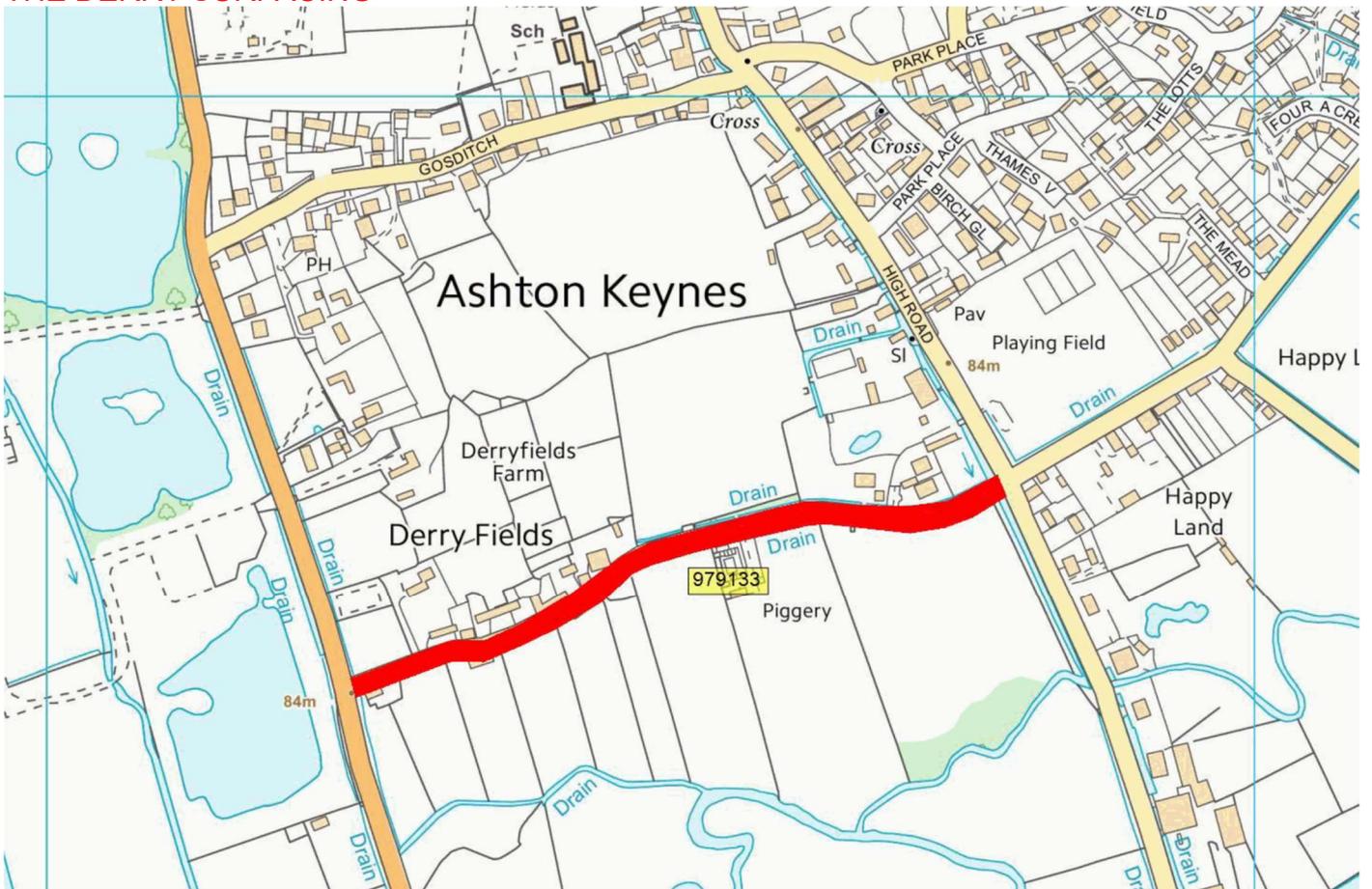


5 year plan 2024/25

HOLLOW STREET, GREAT SOMERFORD, NR MALMESBURY REQUIRES REVIEW



THE DERRY SURFACING



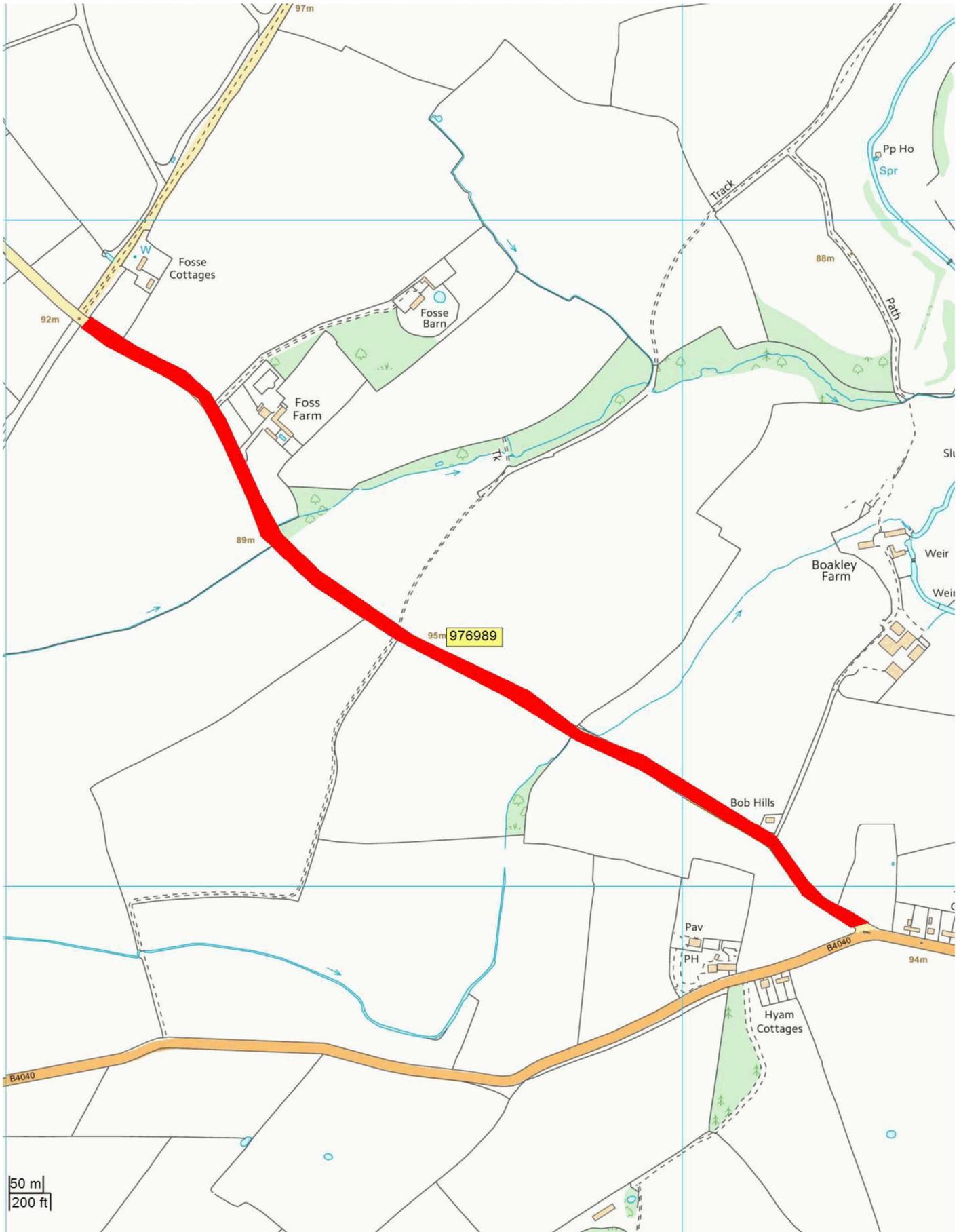
COUNTY BOUNDARY TO B4040 (LUCKINGTON) INLAY LOCAL RECON



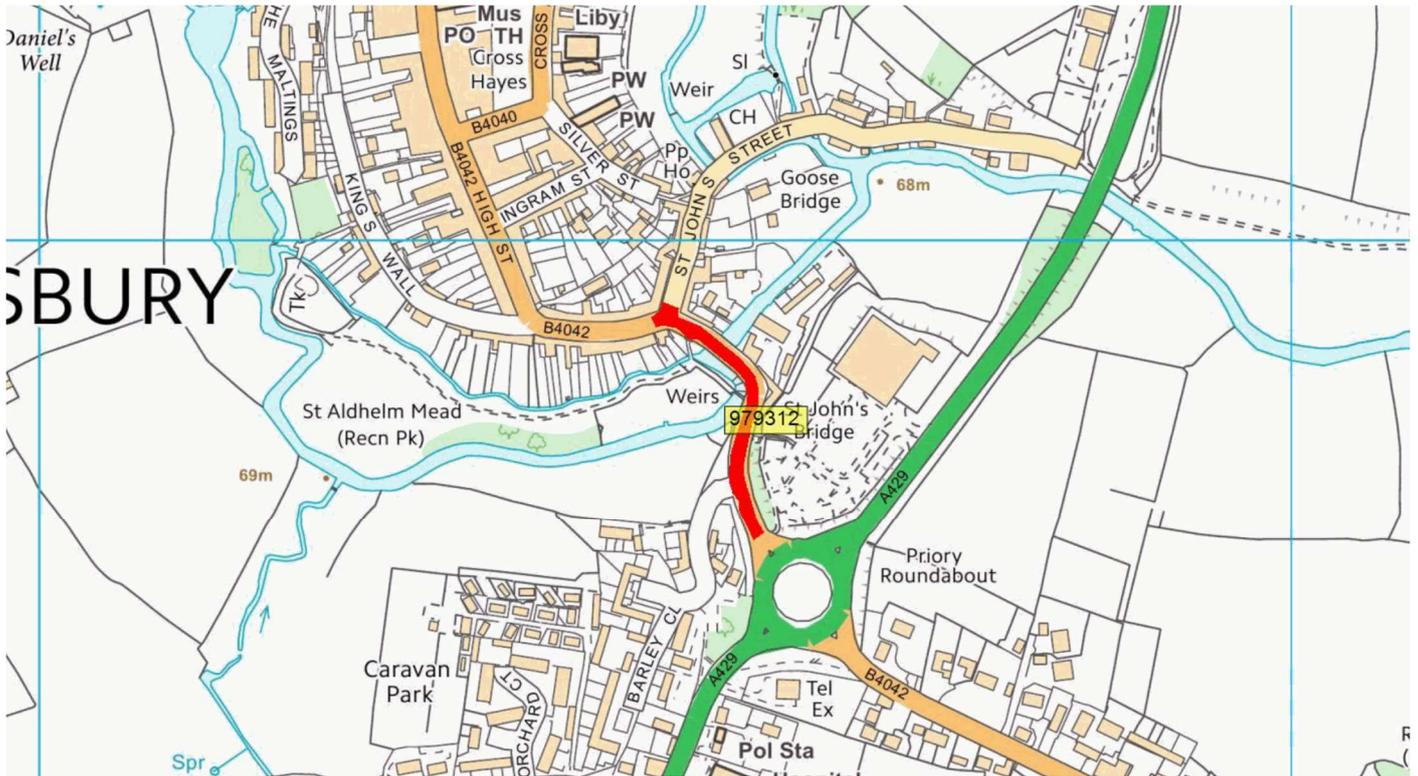
ROAD THROUGH WILLESLEY SURFACE DRESSING



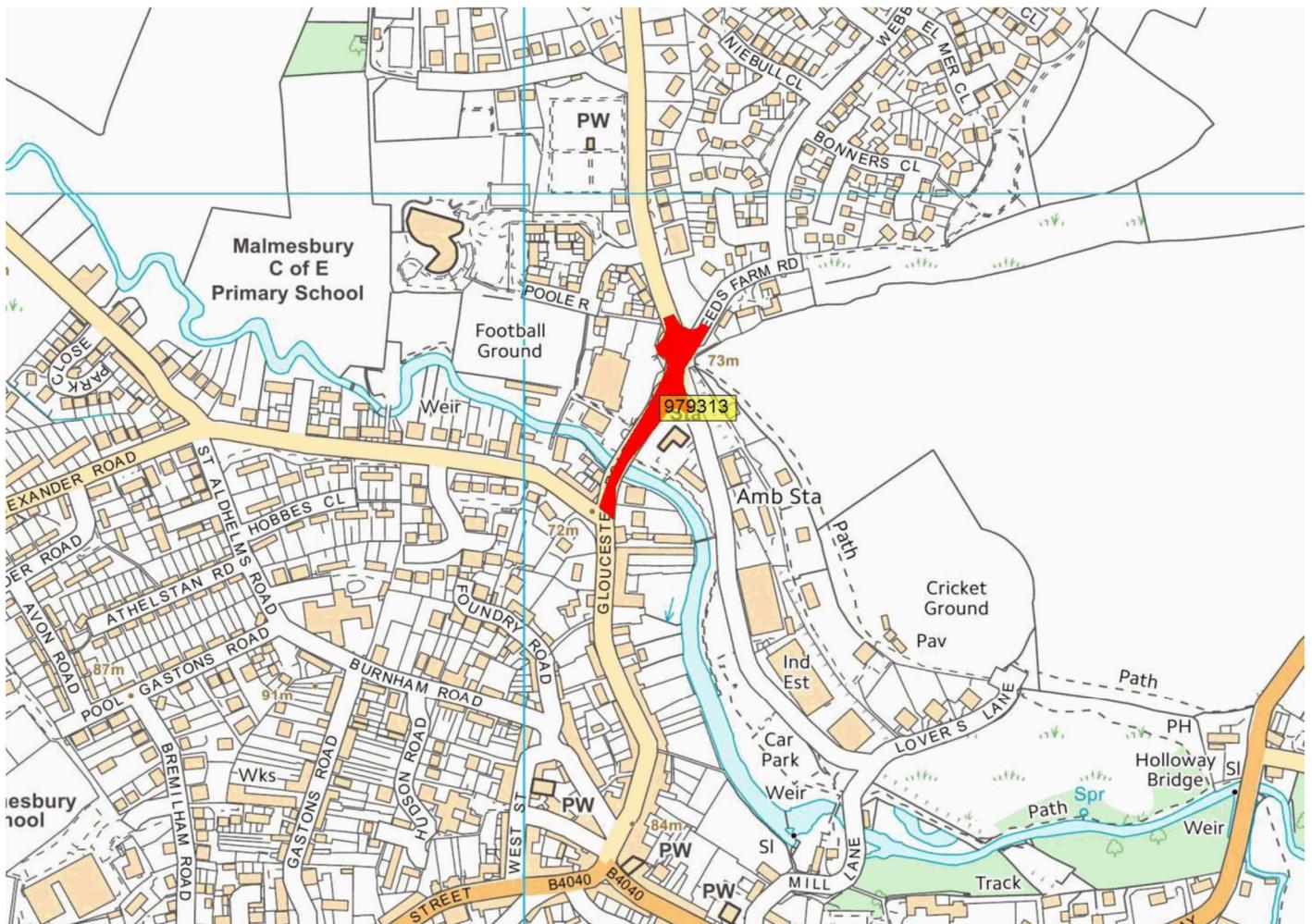
C14 N OF TWATLEY FARM MALMESBURY SURFACE DRESSING



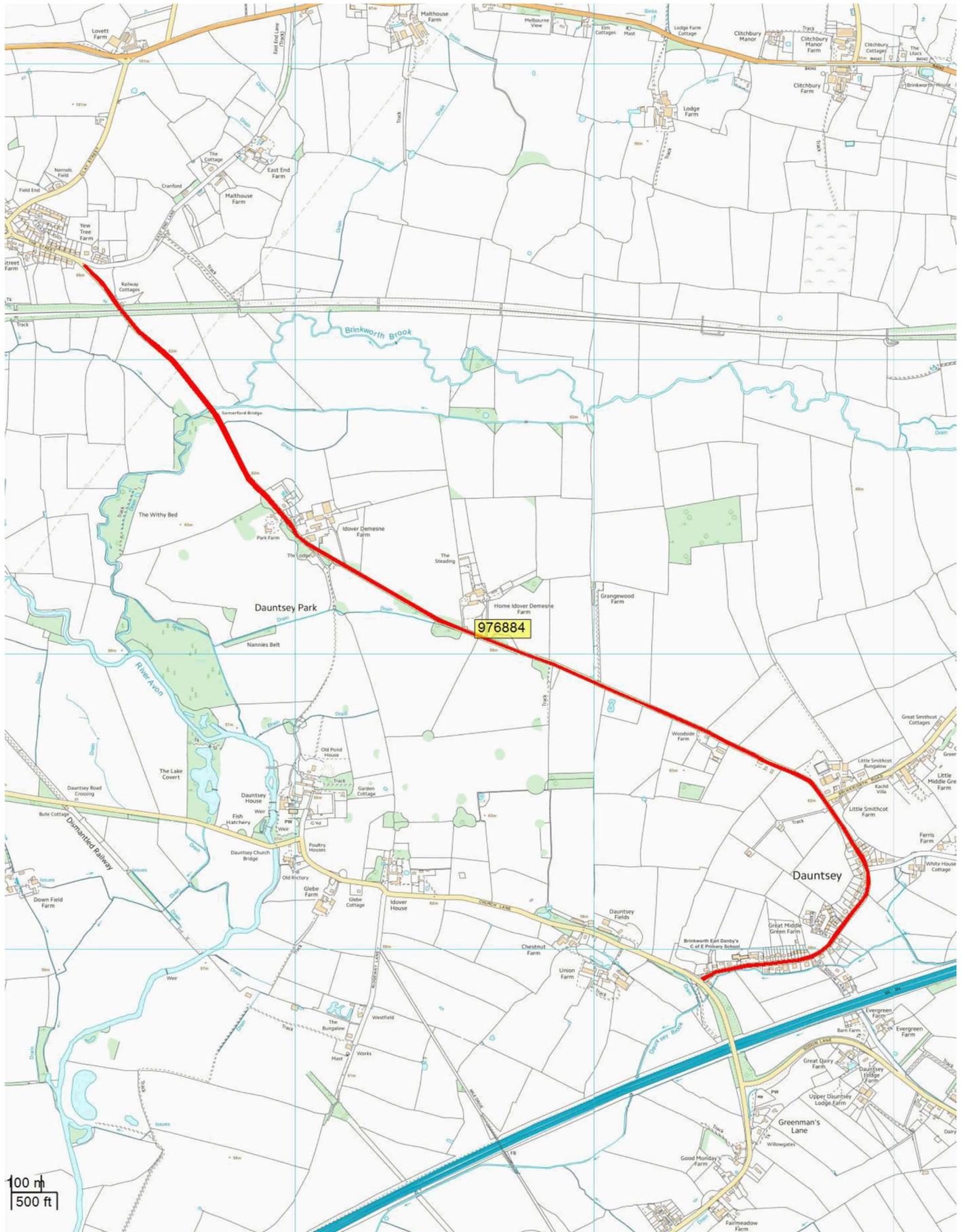
B4042 HIGH STREET PART SURFACING



GLOUCESTER ROAD PART AND FIRESTATION ROUNDABOUTS MILES MAC

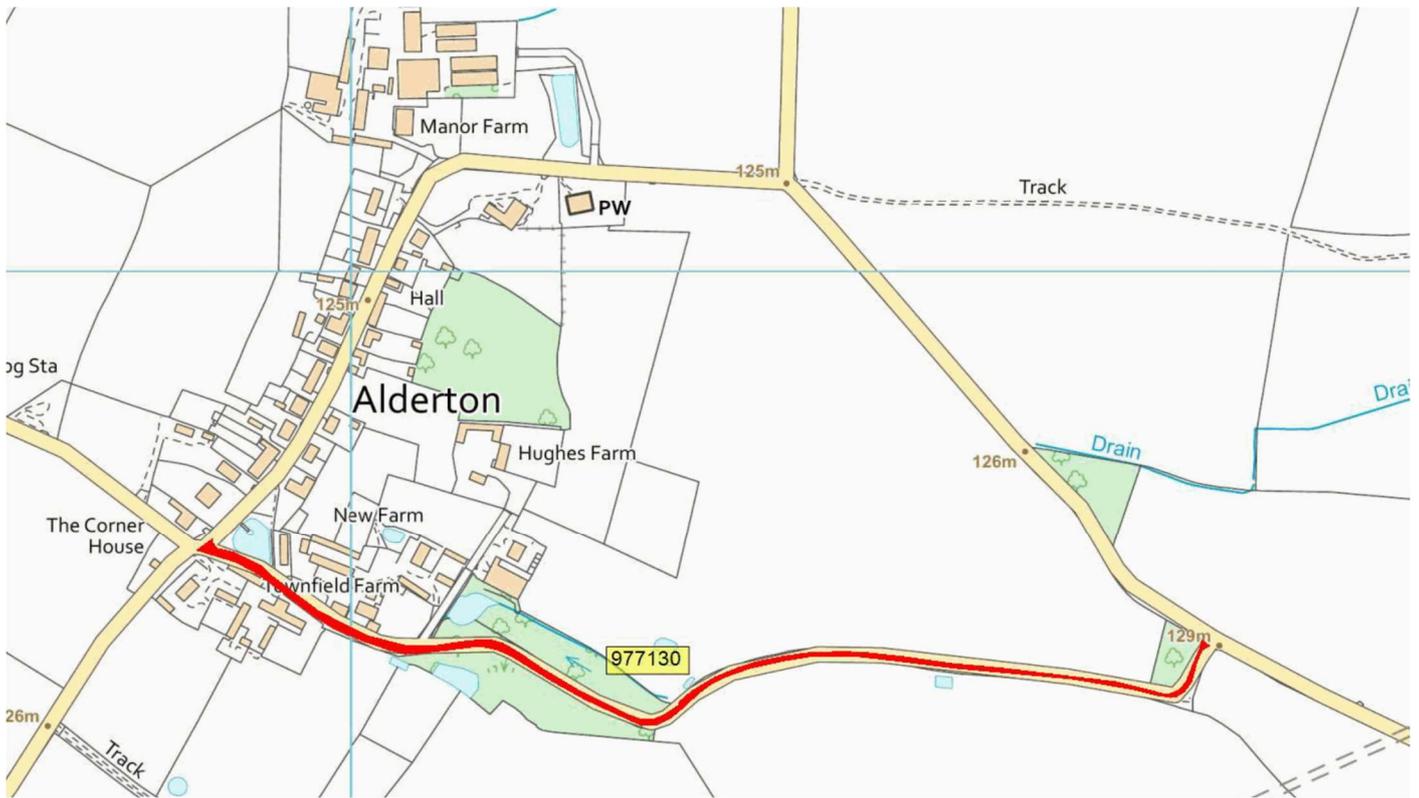


C45 DAUNTSEY TO SOMERFORD SURFACE DRESSING



5 year plan 2025/26

C84 EAST OF ALDERTON CROSSROADS SURFACE DRESSING



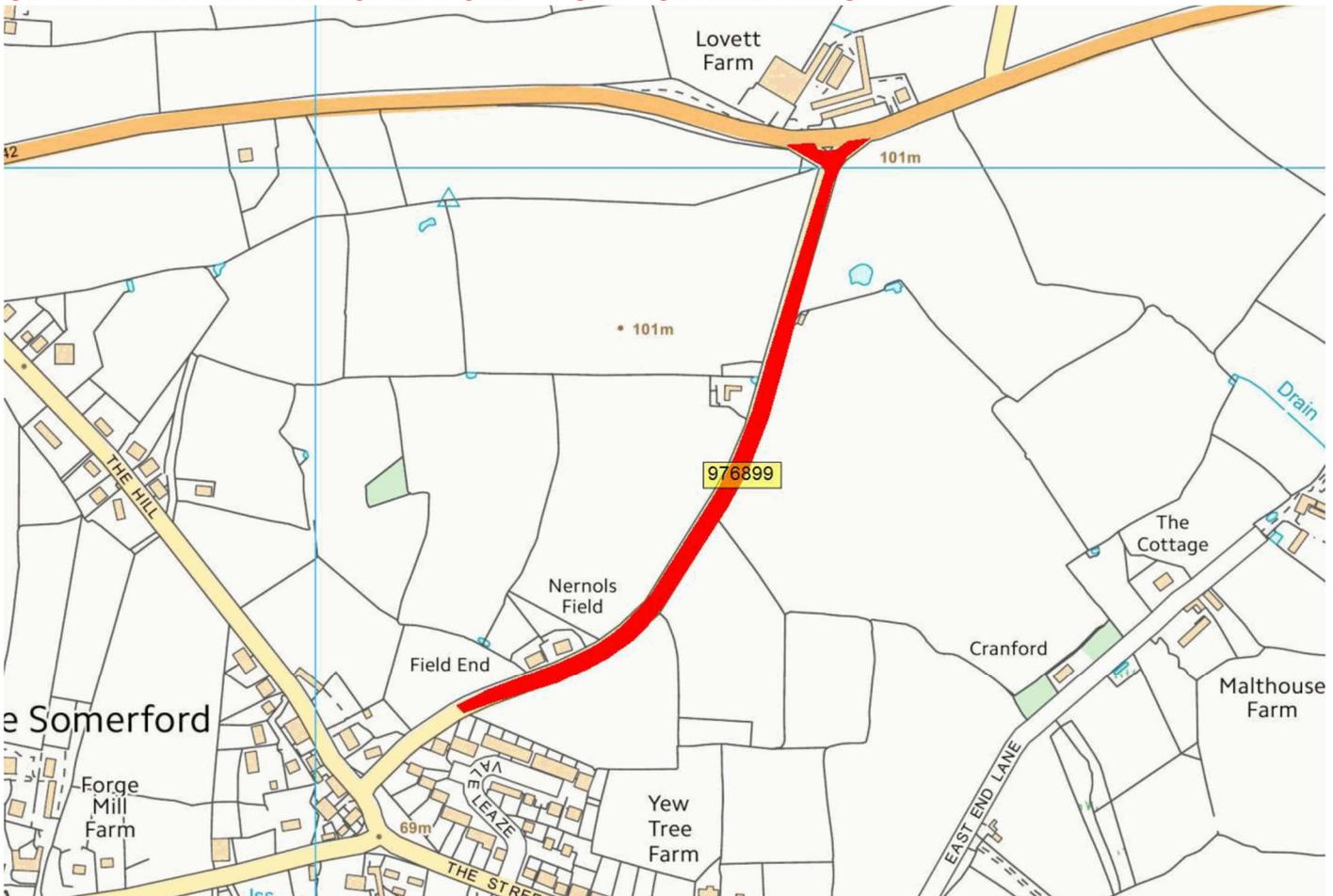
NORTH END GARDENS SHERSTON MICRO ASPHALT



STOPPERS HILL SOMERFORD GREEN SURFACE DRESSING



CLAY STREET LITTLE SOMERFORD SURFACE DRESSING



C76 CRUDWELL TO EASTCOURT SURFACE DRESSING



C92 MURCOTT SURFACE DRESSING



ALLENGROVE LANE LUCKINGTON SURFACE DRESSING

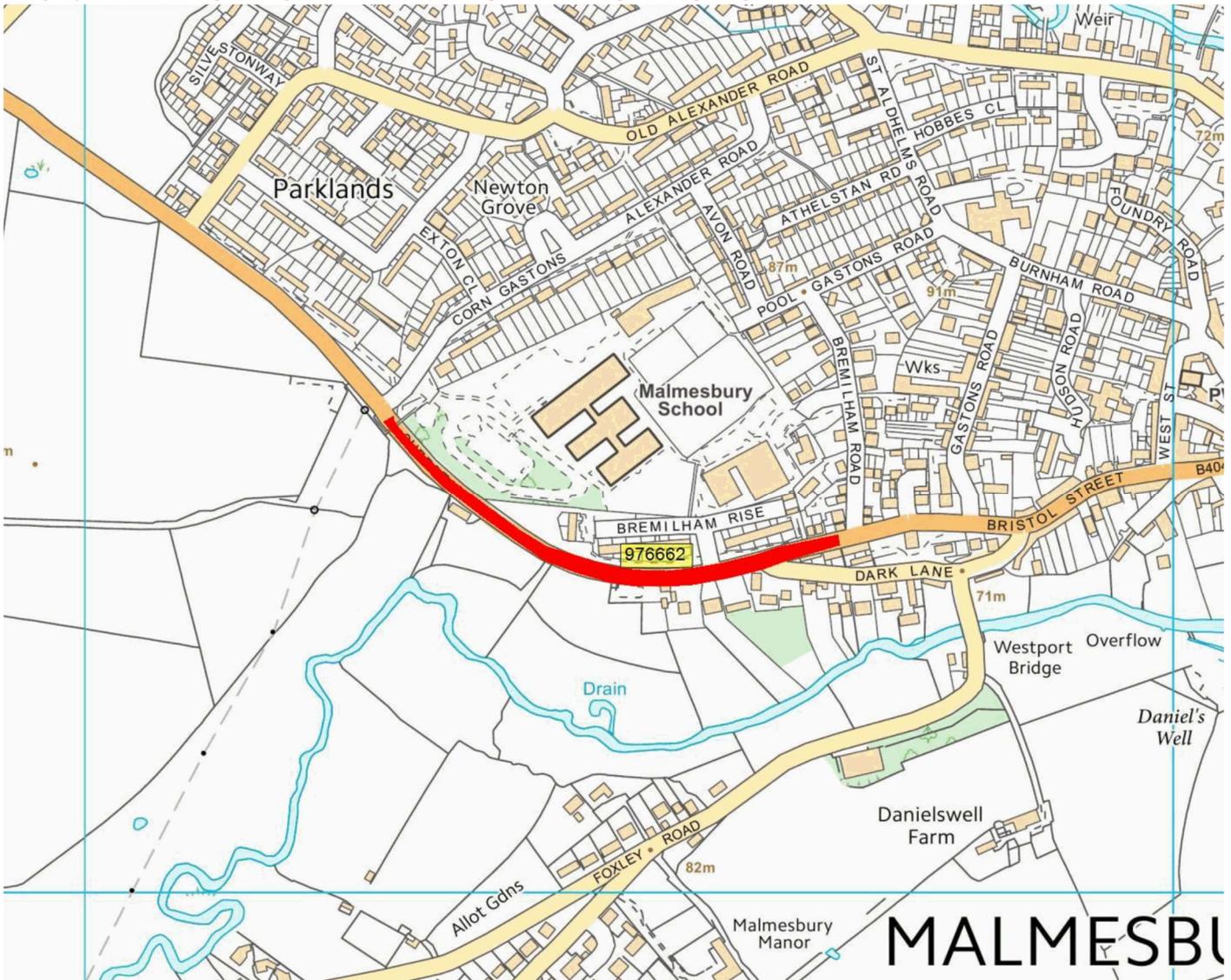


5 year plan 2026/27

COUNTY BOUNDARY TO B4040 (LUCKINGTON) SURFACE DRESSING



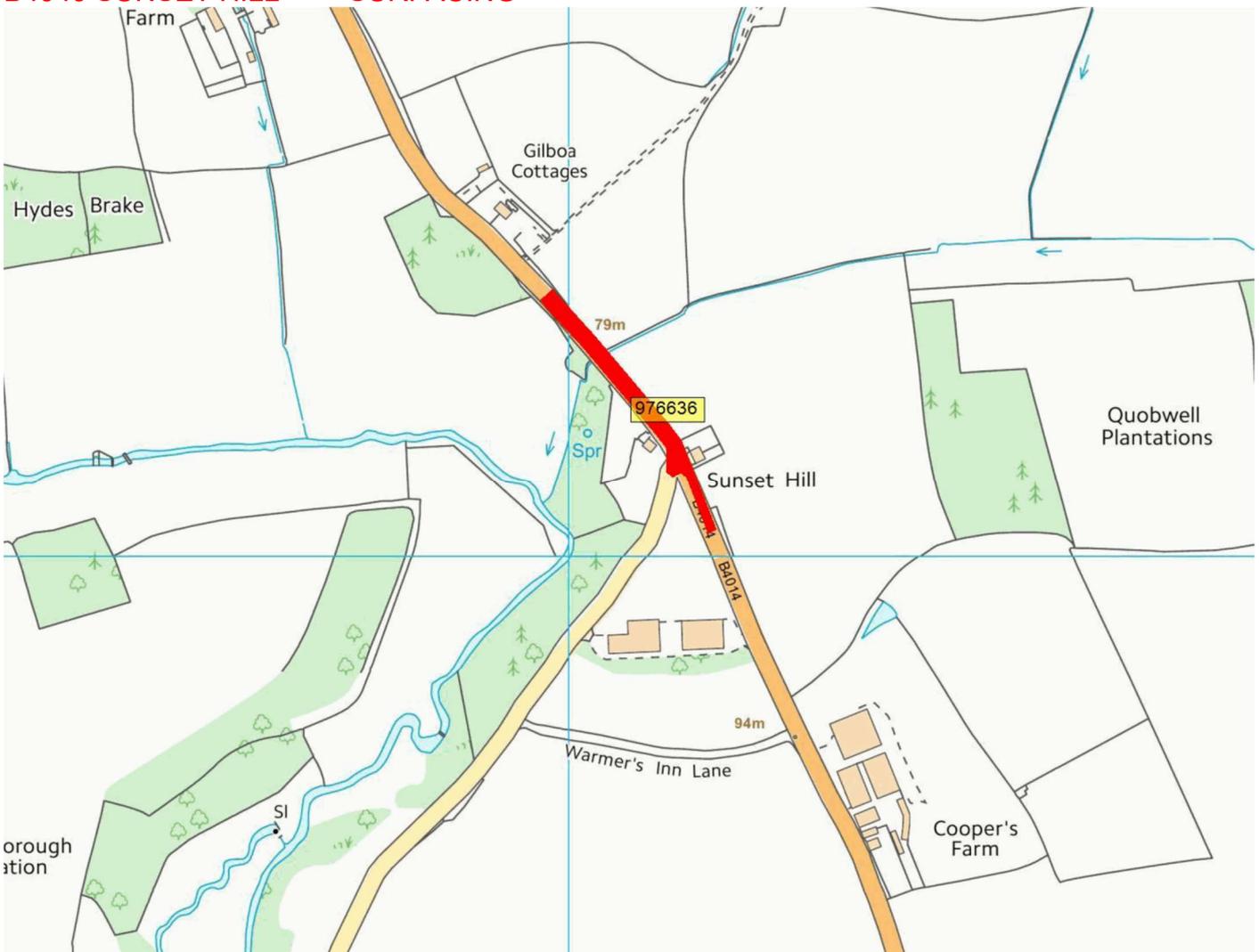
B4040 SHERSTON ROAD MALMESBURY SURFACING



B4040 HIGHSTREET LUCKINGTON PART SURFACING

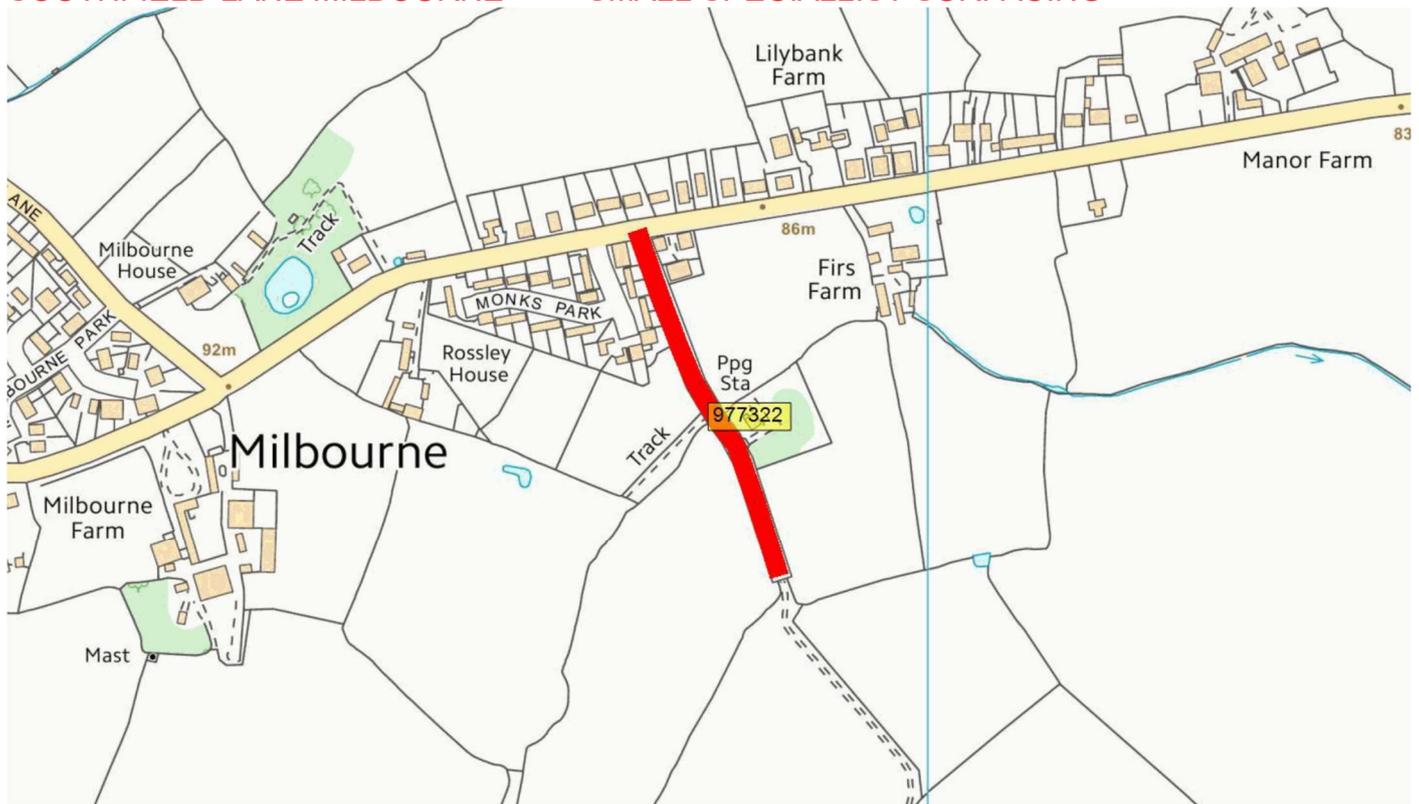


B4040 SUNSET HILL SURFACING

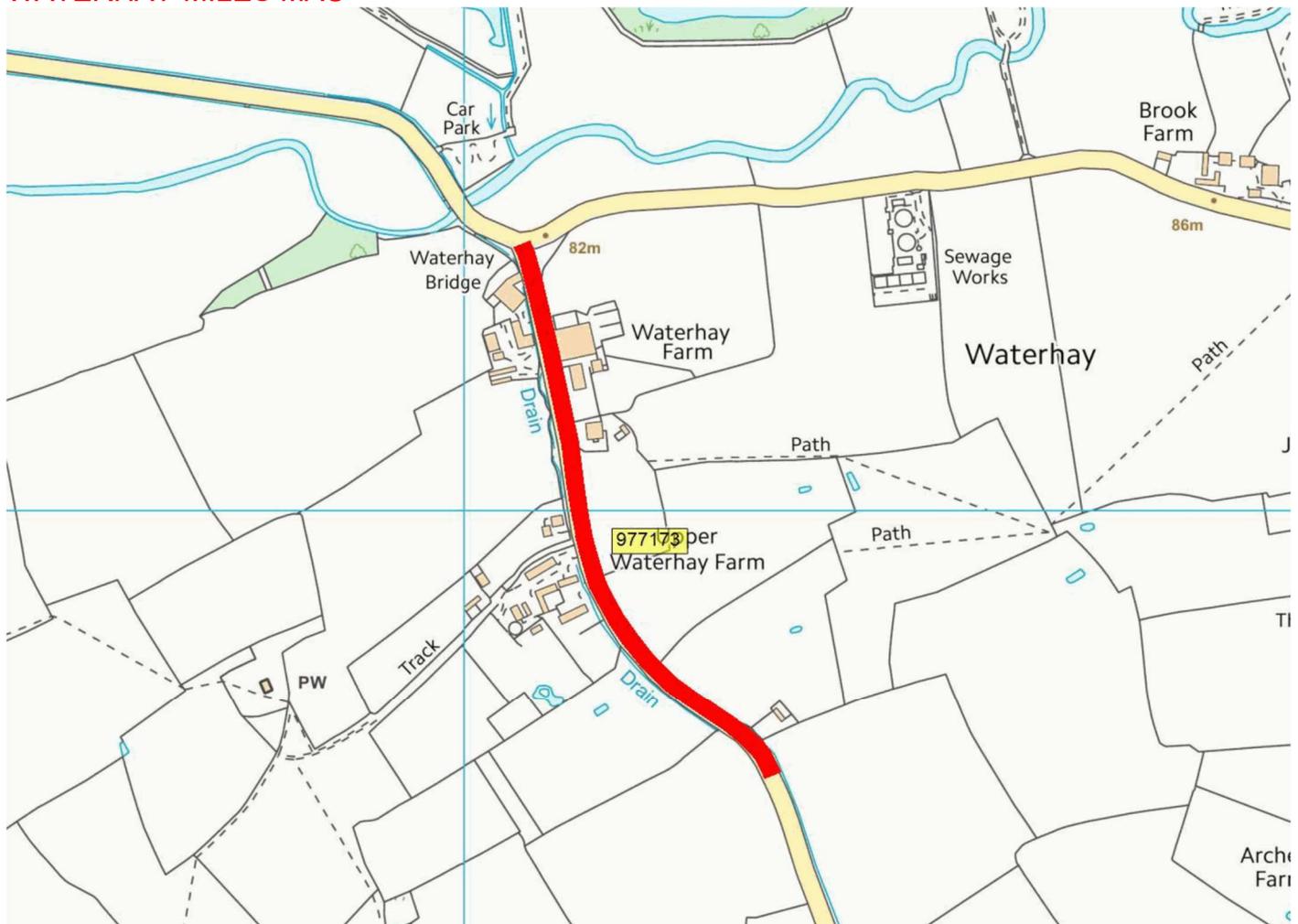


SOUTHFIELD LANE MILBOURNE

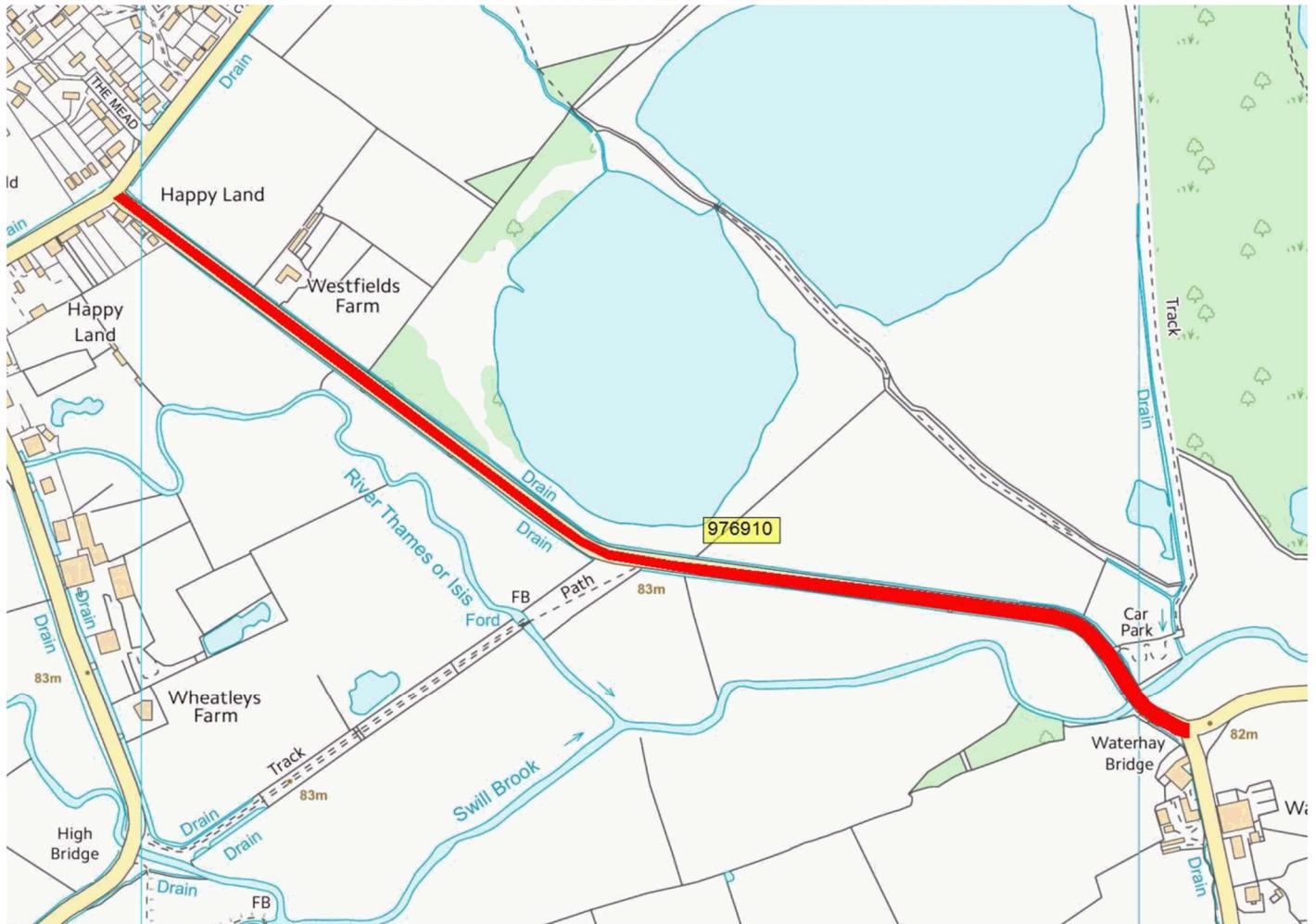
SMALL SPECIALIST SURFACING



WATERHAY MILES MAC



LOWER WATERHAY TO 30 MPH ASTON KEYNES SURFACE DRESSING



C70 - B4040 TO UC LOWER WATERHAY PART MILES MAC

